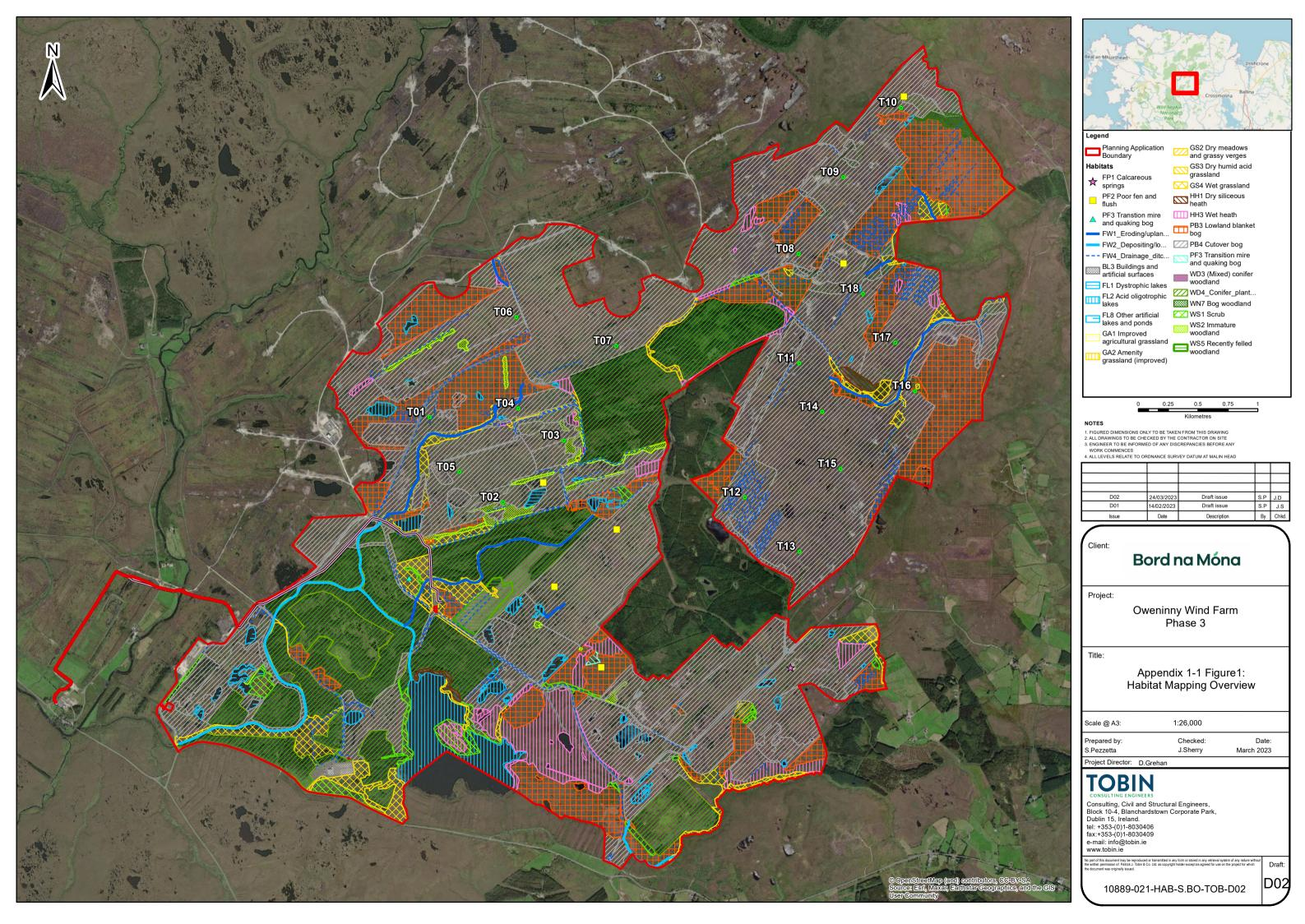
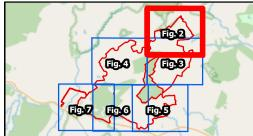
Oweninny Wind Farm Phase 3

Environmental Impact Assessment Report

Appendix 7.1 Habitat Mapping







PF2 Poor fen and flush

FW1_Eroding/upland_rivers

---- FW4_Drainage_ditches

BL3 Buildings and artificial surfaces

GS2 Dry meadows and grassy verges

GS4 Wet grassland

HH3 Wet heath

PB3 Lowland blanket bog

PB4 Cutover bog

WD4_Conifer_plantation

WN7 Bog woodland

WS1 Scrub

,	0.1	0.2	0.3
		Kilometres	

1. FIGURED DIMENSIONS ONLY TO BE TAKEN FROM THIS DRAWING
2. ALL DRAWINGS TO BE CHECKED BY THE CONTRACTOR ON SITE
3. ENGINEER TO BE INFORMED OF ANY DISCREPANCIES BEFORE ANY
WORK COMMENCES
4. ALL LEVELS RELATE TO ORDNANCE SURVEY DATUM AT MALIN HEAD

H					
5					
	D02	24/03/2023	Draft issue	S.P	J.D
ĕ	D01	16/02/2023	Draft issue	S.P	J.S
	Issue	Date	Description	Bv	Chkd.

Bord na Móna

Oweninny Wind Farm Phase 3

Appendix 7-1 Figure 2: Habitat Mapping

1:10,000

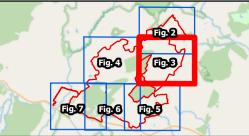
Checked: J.Sherry March 2023

Project Director: D.Grehan

TOBIN

CONSULTING ENGINEERS
Consulting, Civil and Structural Engineers,
Block 10-4, Blanchardstown Corporate Park,
Dublin 15, Ireland.
tel: +353-(0)1-8030406
fax:+353-(0)1-8030409
e-mail: info@tobin.ie
www.tobin.ie





Legend

Planning Application Boundary

Habitats

PF2 Poor fen and flush

FW1_Eroding/upland_rivers

---- FW4_Drainage_ditches

BL3 Buildings and artificial surfaces

FL8 Other artificial lakes and ponds

GS2 Dry meadows and grassy verges

GS4 Wet grassland

HH1 Dry siliceous heath

HH3 Wet heath

PB3 Lowland blanket bog

PB4 Cutover bog

WD4_Conifer_plantation

WS1 Scrub

0	0.1	0.2	0.3	0.
		Vilometree		

1. FIGURED DIMENSIONS ONLY TO BE TAKEN FROM THIS DRAWING
2. ALL DRAWINGS TO BE CHECKED BY THE CONTRACTOR ON SITE
3. ENGINEER TO BE INFORMED OF ANY DISCREPANCIES BEFORE ANY
WORK COMMENCES
4. ALL LEVELS RELATE TO ORDNANCE SURVEY DATUM AT MALIN HEAD

D02	24/03/2023	Draft issue	S.P	J.D
D01	16/02/2023	Draft issue	S.P	J.S
Issue	Date	Description	Bv	Chkd.

Client:

Bord na Móna

Project:

Oweninny Wind Farm Phase 3

Appendix 7-1 Figure 3: Habitat Mapping

1:10,000

Prepared by: S.Pezzetta Checked: J.Sherry March 2023

Project Director: D.Grehan

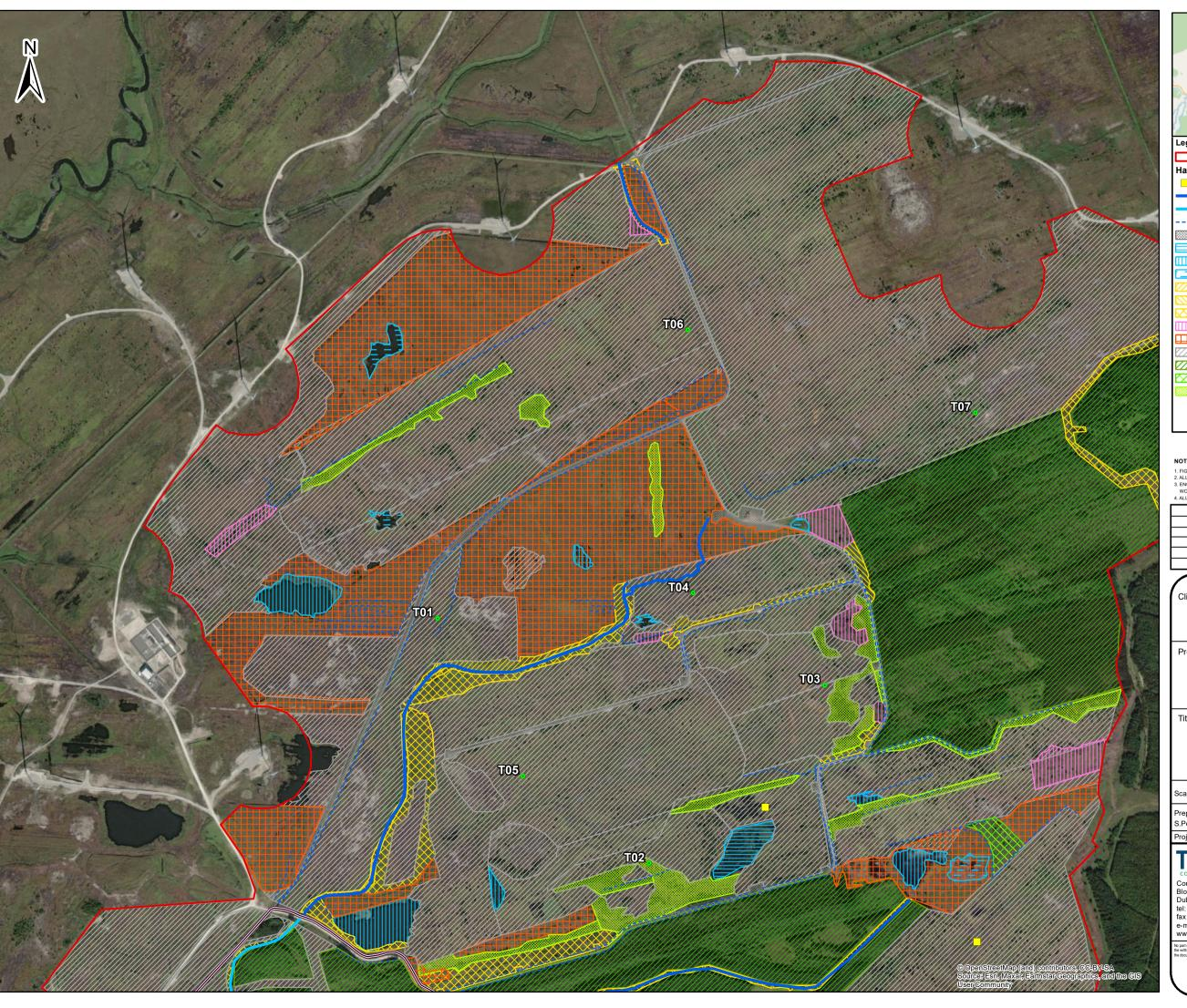
TOBIN

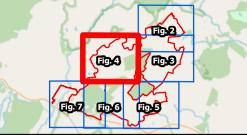
CONSULTING ENGINEERS
Consulting, Civil and Structural Engineers,
Block 10-4, Blanchardstown Corporate Park,
Dublin 15, Ireland.
tel: +353-(0)1-8030406
fax:+353-(0)1-8030409
e-mail: info@tobin.ie
www.tobin.ie

D02

Date:

10889-022-HAB-DDP-TOB-D02





Habitats

PF2 Poor fen and flush

FW1_Eroding/upland_rivers

FW2_Depositing/lowland_rivers

-- FW4_Drainage_ditches BL3 Buildings and artificial surfaces

FL1 Dystrophic lakes

FL2 Acid oligotrophic lakes

FL8 Other artificial lakes and ponds

GS2 Dry meadows and grassy verges GS3 Dry humid acid grassland

GS4 Wet grassland

HH3 Wet heath

PB3 Lowland blanket bog

PB4 Cutover bog

WD4_Conifer_plantation

WS1 Scrub

WS2 Immature woodland

0	0.	1 0	.2 0	.3 (

NOTES

1. FIGURED DIMENSIONS ONLY TO BE TAKEN FROM THIS DRAWING
2. ALL DRAWINGS TO BE CHECKED BY THE CONTRACTOR ON SITE
3. ENGINEER TO BE INFORMED OF ANY DISCREPANCIES BEFORE ANY
WORK COMMENCES
4. ALL LEVELS RELATE TO ORDNANCE SURVEY DATUM AT MALIN HEAD

D02	24/03/2023	Draft issue	S.P	J.D
D01	16/02/2023	Draft issue	S.P	J.S
Issue	Date	Description	Bv	Chkd.

Client:

Bord na Móna

Project:

Oweninny Wind Farm Phase 3

Appendix 7-1 Figure 4: Habitat Mapping

Scale @ A3: 1:10,000

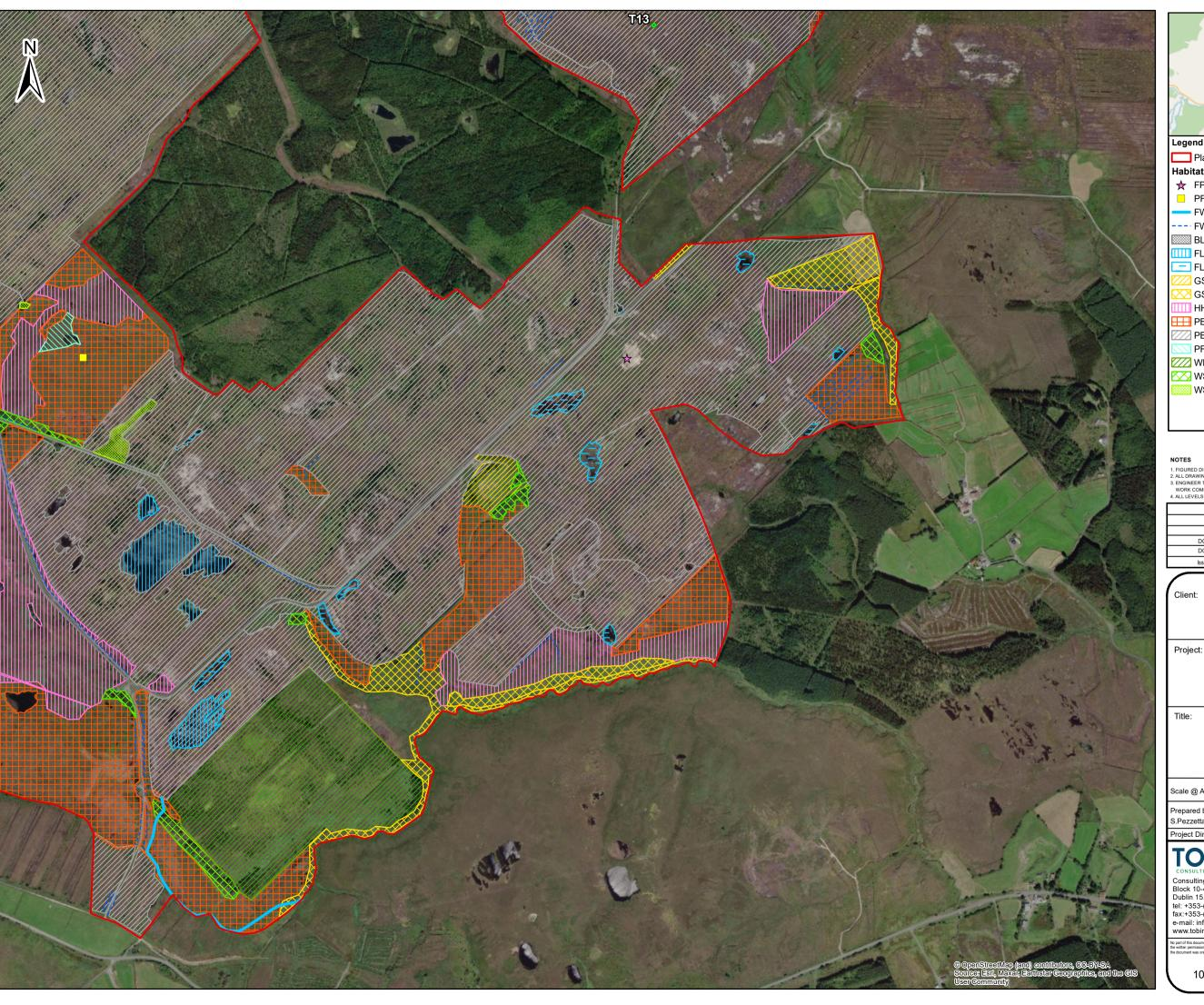
Prepared by: S.Pezzetta Checked: Date: J.Sherry March 2023

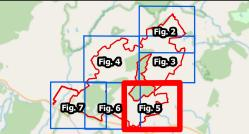
Project Director: D.Grehan

TOBIN

CONSULTING ENGINEERS
Consulting, Civil and Structural Engineers,
Block 10-4, Blanchardstown Corporate Park,
Dublin 15, Ireland.
tel: +353-(0)1-8030406
fax:+353-(0)1-8030409
e-mail: info@tobin.ie
www.tobin.ie

10889-022-HAB-DDP-TOB-D02





Habitats

★ FP1 Calcareous springs

PF2 Poor fen and flush

FW2_Depositing/lowland_rivers

FW4_Drainage_ditches

BL3 Buildings and artificial surfaces

III FL2 Acid oligotrophic lakes FL8 Other artificial lakes and ponds

GS2 Dry meadows and grassy verges

GS4 Wet grassland

HH3 Wet heath

PB3 Lowland blanket bog

PB4 Cutover bog

PF3 Transition mire and quaking bog

WD4_Conifer_plantation

WS1 Scrub

WS2 Immature woodland

0	0.1	0.2	0.3	0.4
		I/ilaas ataa a		

1. FIGURED DIMENSIONS ONLY TO BE TAKEN FROM THIS DRAWING
2. ALL DRAWINGS TO BE CHECKED BY THE CONTRACTOR ON SITE
3. ENGINEER TO BE INFORMED OF ANY DISCREPANCIES BEFORE ANY
WORK COMMENCES
4. ALL LEVELS RELATE TO ORDNANCE SURVEY DATUM AT MALIN HEAD

D02	24/03/2023	Draft issue	S.P	J.D
D01	16/02/2023	Draft issue	S.P	J.S
Issue	Date	Description	Bv	Chkd.

Bord na Móna

Project:

Oweninny Wind Farm Phase 3

Appendix 7-1 Figure 5: Habitat Mapping

Scale @ A3: 1:10,000

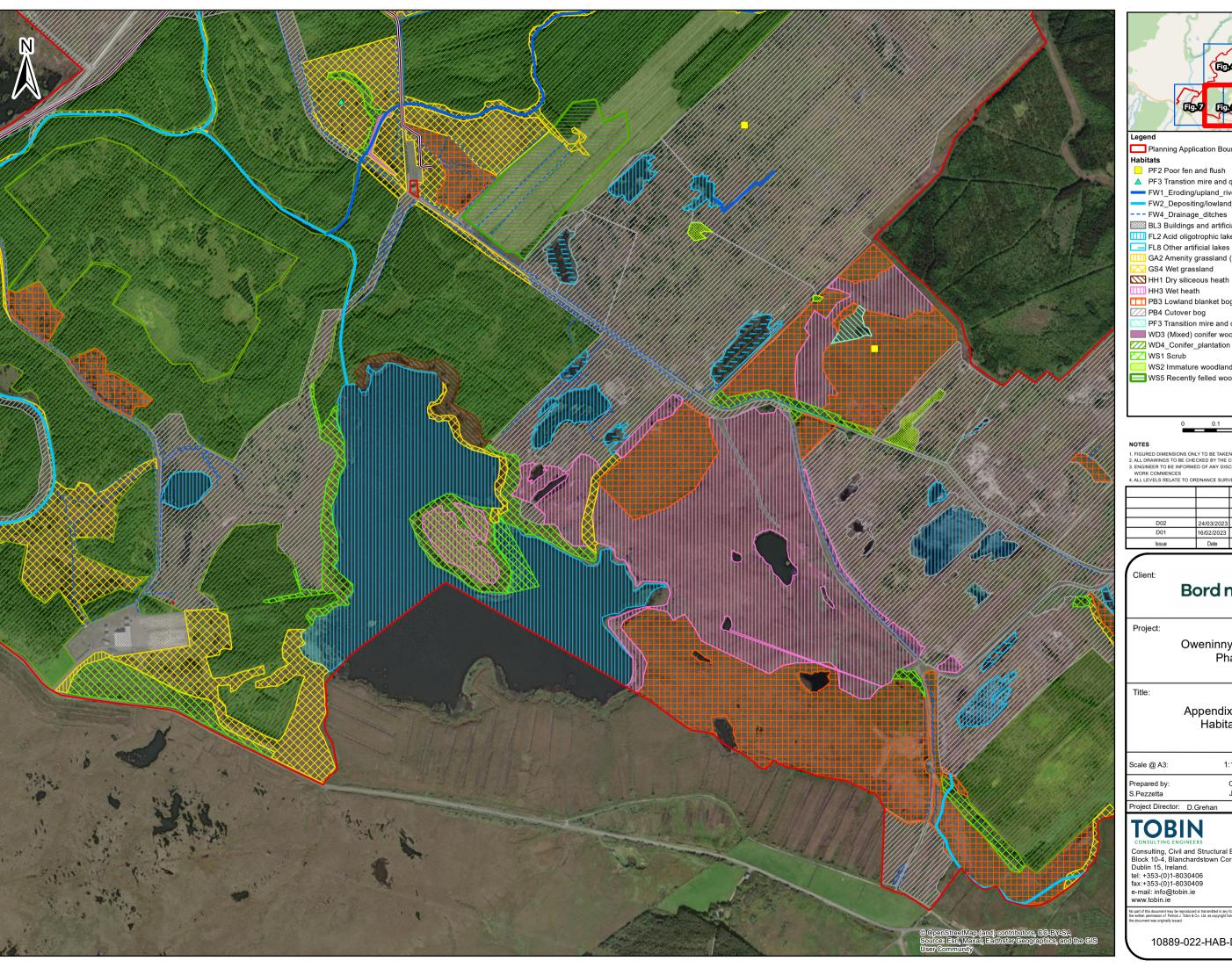
Prepared by: S.Pezzetta Checked: Date: J.Sherry March 2023

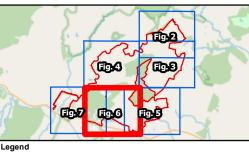
Project Director: D.Grehan

TOBIN

CONSULTING ENGINEERS
Consulting, Civil and Structural Engineers,
Block 10-4, Blanchardstown Corporate Park,
Dublin 15, Ireland.
tel: +353-(0)1-8030406
fax:+353-(0)1-8030409
e-mail: info@tobin.ie
www.tobin.ie

10889-022-HAB-DDP-TOB-D02





Habitats

PF2 Poor fen and flush

▲ PF3 Transtion mire and quaking bog FW1_Eroding/upland_rivers

FW2_Depositing/lowland_rivers

-- FW4_Drainage_ditches

BL3 Buildings and artificial surfaces

III FL2 Acid oligotrophic lakes

FL8 Other artificial lakes and ponds

GA2 Amenity grassland (improved)

GS4 Wet grassland

HH3 Wet heath

TPB3 Lowland blanket bog PB4 Cutover bog

PF3 Transition mire and quaking bog

WD3 (Mixed) conifer woodland

WD4_Conifer_plantation

WS1 Scrub

WS2 Immature woodland

WS5 Recently felled woodland

	0.1	0.2	0.5	- 0.
0	0.1	0.2	0.3	0

NOTES

NOTES

1. FIGURED DIMENSIONS ONLY TO BE TAKEN FROM THIS DRAWING

2. ALL DRAWINGS TO BE CHECKED BY THE CONTRACTOR ON SITE

3. ENGINEER TO BE INFORMED OF ANY DISCREPANCIES BEFORE ANY WORK COMMENCES

4. ALL LEVELS RELATE TO ORDNANCE SURVEY DATUM AT MALIN HEAD

D02	24/03/2023	Draft issue	S.P	J.D
D01	16/02/2023	Draft issue	S.P	J.S
euzel	Date	Description	Rv	Chkd

Client:

Bord na Móna

Project:

Oweninny Wind Farm Phase 3

Appendix 7-1 Figure 6: Habitat Mapping

1:10,000 Scale @ A3:

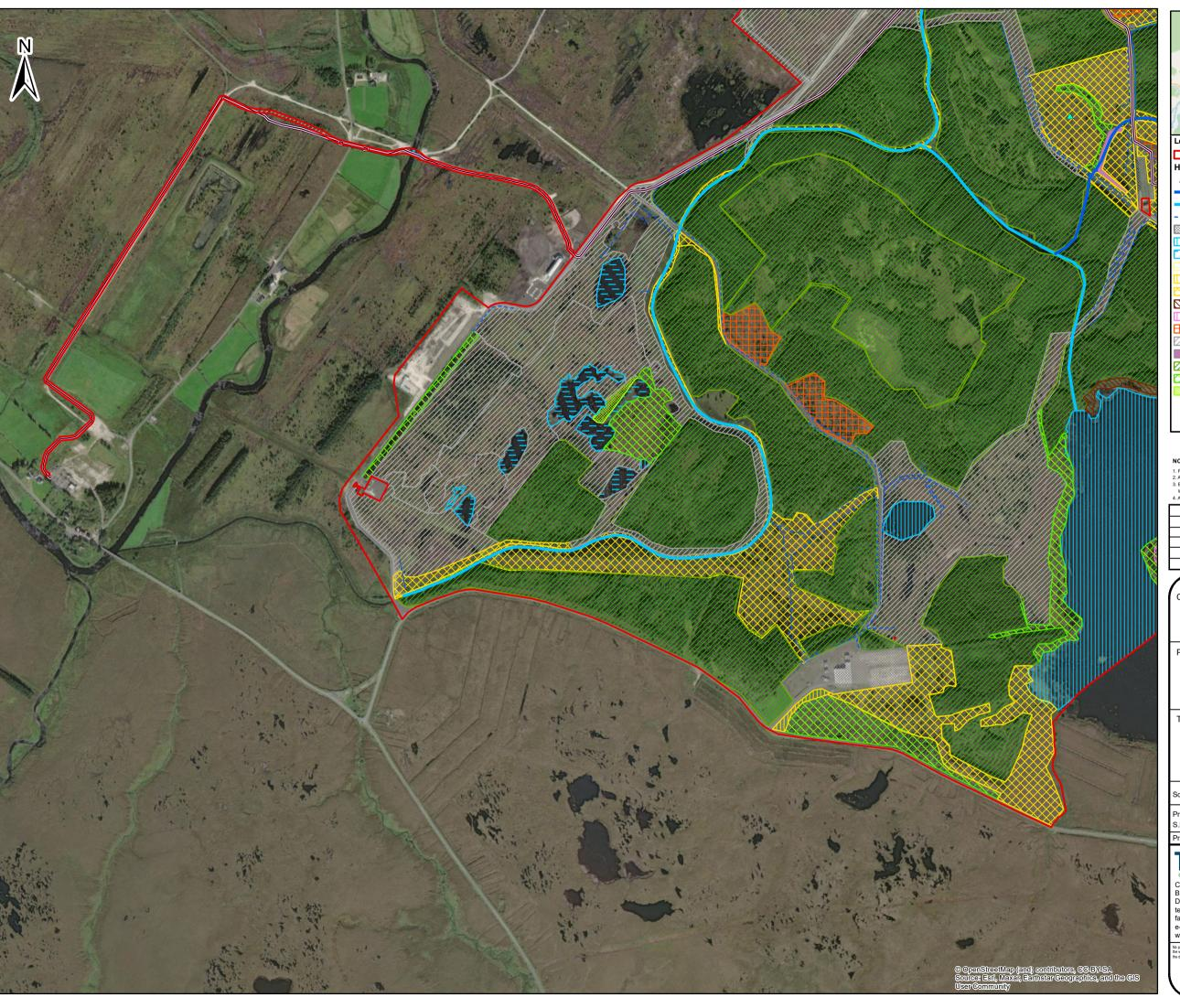
Prepared by: S.Pezzetta Checked: Date: J.Sherry March 2023

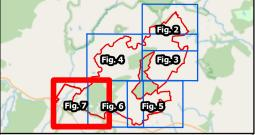
Project Director: D.Grehan

TOBIN

CONSULTING ENGINEERS
Consulting, Civil and Structural Engineers,
Block 10-4, Blanchardstown Corporate Park,
Dublin 15, Ireland.
tel: +353-(0)1-8030406
fax:+353-(0)1-8030409
e-mail: info@tobin.ie
www.tobin.ie

D02 10889-022-HAB-DDP-TOB-D02





Habitats

△ PF3 Transtion mire and quaking bog

FW1_Eroding/upland_rivers

FW2_Depositing/lowland_rivers

--- FW4_Drainage_ditches BL3 Buildings and artificial surfaces

FL2 Acid oligotrophic lakes

FL8 Other artificial lakes and ponds

GA1 Improved agricultural grassland GA2 Amenity grassland (improved)

GS4 Wet grassland

HH1 Dry siliceous heath HH3 Wet heath

PB3 Lowland blanket bog

PB4 Cutover bog

WD3 (Mixed) conifer woodland

WD4_Conifer_plantation

WS1 Scrub

WS2 Immature woodland

(0.	1 0	.2	0.3
		IZ:1		

NOTES

1. FIGURED DIMENSIONS ONLY TO BE TAKEN FROM THIS DRAWING
2. ALL DRAWINGS TO BE CHECKED BY THE CONTRACTOR ON SITE
3. ENGINEER TO BE INFORMED OF ANY DISCREPANCIES BEFORE ANY
WORK COMMENCES
4. ALL LEVELS RELATE TO ORDNANCE SURVEY DATUM AT MALIN HEAD

D02	24/03/2023	Draft issue	S.P	J.D
D01	16/02/2023	Draft issue	S.P	J.S
euzel	Date	Description	Rv	Chkd

Client:

Bord na Móna

Oweninny Wind Farm Phase 3

Appendix 7-1 Figure 7: Habitat Mapping

1:10,000 Scale @ A3:

Prepared by: S.Pezzetta Checked: Date: J.Sherry March 2023

Project Director: D.Grehan

TOBIN

CONSULTING ENGINEERS
Consulting, Civil and Structural Engineers,
Block 10-4, Blanchardstown Corporate Park,
Dublin 15, Ireland.
tel: +353-(0)1-8030406
fax:+353-(0)1-8030409
e-mail: info@tobin.ie
www.tobin.ie

10889-022-HAB-DDP-TOB-D02